

International Civil Aviation Organization South American Regional Office

South Atlantic Safety Oversight Group – First Meeting (SAT SOG/01)

(Miami, Florida, United States, 13 to 17 March 2023)

DRAFT VERSION 0.0

SUMMARY OF DISCUSSIONS

0. Introduction

- **0.1** The First Meeting of the South Atlantic Safety Oversight Group (SAT SOG/01) was held, thanks to the kind collaboration of IATA, from 13 to 17 march 2023, in Miami, Florida, United States.
- **0.2** The lists of participants and meeting documentation are provided in **Appendix A** and **Appendix B** respectively.
- 0.3 Mr. Luiz Antonio (Brazil) chaired the meeting...
- **0.4** At its opening session the Group adopted the following agenda and agreed on the proposed work schedule:
- Agenda Item 1: Opening and review of latest developments
 - 1.a) Adoption of the Agenda
 - 1.b) Status of follow-up actions from ACM-S meeting
 - 1.c) Latest significant international aviation developments
 - 1.d) Review outcome of last meetings (SAT IMG) which are of relevance to the SAT SOG
- Agenda Item 2: SAT SOG ToRs implementation
 - 2.a) SAT SOG working plan
 - 2.b) Communications plan: SAT SOG stakeholders
 - 2.c) SAT Safety Policy
 - 2.d) Deliverable guidelines to SAT Safety Report
 - 2.e) Delimitation of the SAT geographical area and assignments for reviewing SAT-SOG Terms of Reference (TOR)
 - 2.f) States/ANSP Safety Management Updates
- Agenda Item 3: Database and common repository
 - 3.a) Analysis on results of RMAs survey and sample data collection
 - 3.b) Analysis of actions to harmonize/standardize RMAs procedures
 - 3.c) Feasibility of a common repository of safety occurrences

-2- SOD ver 0.0

3.d) Benchmarking with NAT SOG and NAT CMA. Fast Track Procedures

Agenda Item 4: SAT Air Traffic statistics

- 4.a) Status of Conclusion 24/06: Traffic Statistics
- 4.b) RMAs capacities regarding Statistic on navigation specifications of aircraft. EUR-SAM corridor and AORRA airspaces.
- 4.c) Sources of statistical forecast. Traffic forecasting and statistical analysis.
- 4.d) Reports on Traffic Statistics

Agenda Item 5: Collision risk assessment and LHD

- 5.a) Status of Conclusion 24/07: Reduction in Collision Risk Assessment and large Height Deviation LHD
- 5.b) States responsibilities on height monitoring.
- 5.c) Mitigation of LHD: ATS incidents analysis, Human factors and AIDC. Related states /ANSPs programs.
- 5.d) Collision risk assessment: CARSAMMA, ARMA; SATMA
- 5.e) Analysis on RMAs issues on data reporting quality and format
- 5.f) Analysis on RMAs issues on coordination, streamlining of processes
- 5.g) Actions to harmonize/standardize RMAs procedures related to LHD, LLD and LLE calculation

Agenda Item 6: Safety Training and Workshops

- 6.a) ICAO Safety Training
- 6.b) IATA Safety Training
- 6.c) Other Safety Training Issues (Industry, Organization, etc.)

Agenda Item 7: Any other business

- 7.a) Future work programme and follow-up actions
- 7.b) Next meetings
- 7.c) Report to the next SAT SG/01 meeting

1. **Opening and review of latest developments**

Status of follow-up actions from ACM-S meeting

1.1 The Special Atlantic Coordination Meeting (ACM-S) was held in Madrid, Spain from 23 to 24 June 2022. The main objective of the Special Atlantic Coordination Meeting was to re-start the South Atlantic (SAT) discussions on the harmonization and cross-regional coordination for the enhancement of remote oceanic operations in the Atlantic that were interrupted during the COVID-19 crisis. The full SoD of the ACM-S meeting is provided at the portal icao int, in the following link:

https://portal.icao.int/SATSOG/SAT%20SOG_01/Shared%20Documents/_SATIMG01%20SoD%20Final.pdf

1.2 The ACM-S meeting approved 10 actions, concerning to SAT SOG and/or SAT IMG activities. A follow up Table and comments on the actions is presented at **Appendix C**, supported with references from SAT-24 and S-SAT meetings. The Meeting verified that all the actions concerned to SAT SOG group were addressed by the present meeting agenda.

Review outcome of last meetings (SAT IMG) which are of relevance to the SAT

- 1.3 The First Meeting of the South Atlantic Implementation Management Group (SAT IMG/01) was held from 21 to 24 November 2022, in Abidjan, Côte d'Ivoire. A number of safety management matters were discussed at SAT IMG/01, based on papers presented by SAT SOG members, inter alia, the proposed SAT Safety policy that aims to provide a framework in order to introduce the necessary safety enhancement and enable the Region to align its work with the Global Aviation Safety Plan (GASP) goals.
- 1.4 The Meeting remarked the need of maintain a mutual collaboration between both, SAT IMG and SAT SOG groups, also the harmonization of priorities of the two corresponding working plans.
- 1.5 The SAT IMG/01 approved Decisions are provided at **Appendix D.** The SAT SOG/01 meeting take note of Decision SAT IMG/01-3, directed to share the results of survey on PBCS implementation with the 3 RMAs. <u>The Meeting appointed the Secretariat to follow up the sharing of the named Survey results.</u> (Action 01-01)

41st Assembly ICAO

1.6 The Meeting noted the information on the ICAO priorities for the 41st ICAO Assembly (A-41) and the next triennium, which highlighted the focus on innovation and resilience.

2. SAT SOG ToRs implementation

SAT SOG working plan

- 2.1 A bi-annual working programme was presented to the Meeting that will allow SAT SOG to review and update its safety oversight strategies, identify emerging risks, and collaborate with stakeholders to address them. The implementation of the bi-annual m will involve the following steps:
 - a) Formation of a dedicated team: SAT SOG will form a team comprising industry experts, regulators, and stakeholders to oversee the programme's implementation.
 - b) Development of a work plan: The team will develop a comprehensive work plan that outlines the activities, timelines, and resources needed to execute the programme, including methods and tools to analyze the implementation of a common safety-related occurrence database for the three regional monitoring agencies.
 - c) Communication and Collaboration: The team will engage stakeholders to ensure that they understand the goals and objectives of the programme, it will foster collaboration and enhance its effectiveness.

-4- SOD ver 0.0

- d) Execution and Monitoring: The team will execute the programme according to the work plan and monitor its progress to ensure it meets its objectives.
- 2.2 The implementation of a bi-annual working programme will have the following benefits:
 - e) Improved Safety Oversight: it will enhance SAT SOG's ability to identify and manage safety risks, leading to improved safety oversight and a safer aviation industry.
 - f) Compliance with ICAO Standards: it will ensure that the region remains compliant with ICAO safety standards, enhancing its reputation in the international aviation community.
 - g) Collaboration: it will promote collaboration among stakeholders, facilitating the sharing of best practices and developing innovative safety solutions.
 - h) Alignment with meetings conclusions/decisions: The bi-annual working programme will allow SAT SOG to implement actions related to the conclusions drawn from item 07 of the ACM-S meeting, which refers to the pending items of Conclusions SAT 24/06-07. This plan also aims to monitor the actions regarding the SAT IMG 01 Decisions.
- 2.3 The Meeting agrees the *SAT SOG's Bi-annual Working Programme Version* as shown in the **Appendix E**, however highlighted the need of a permanent synchronization of the SAT SOG programme with the activities of other concerned parties; SAT IMG (and contributory bodies), SAT SG, ACM and PIRGS, also taking note of the NAT Region groups activities. As well, the period of time between SAT SOG consecutive meeting, and between SAT SOG and SAT IMG meetings, is relevant to obtain efficiency.
- 2.4 The working programme is a living document. It is recommended to be periodically reviewed, thus producing new document versions. The Secretariat (SAM Regional Office) was appointed to coordinate / harmonize the bi annual Working programme with its pairs of Paris, Dakar, Nairobi and Mexico Regional Offices, in order to adjust and maintain updated the said programme. (Action 01-02)

Communications plan: SAT SOG stakeholders

- 2.5 The meeting analyzed that a communication plan is a document that outlines how this group will communicate with its stakeholders. First, SAT SOG did a stakeholder analysis by identifying key stakeholders' needs, expectations, and concerns. As a result, SAT SOG's Stakeholders Register was created (see **Appendix F1**), which must be filled with the following data by the POC point according to its identification (ID):
 - a) Stakeholder;
 - b) Point of Contact (POC) full name;
 - c) Country and organisation;
 - d) Telephone; and
 - e) E-mail.
- 2.6 The engagement of the stakeholders will be performed together with the communication plan. Communication management and stakeholder management are intrinsically linked since communication is essential to promote stakeholder engagement, allowing interaction between stakeholders

and the group's chair. Through this process, it will be possible to identify the stakeholders, plan their engagement, and manage it. Thus, communication must be appropriate to avoid misunderstandings of tasks, and it is possible to map the needs, relationships, and expectations of all stakeholders.

- 2.7 The communication plan proposed for this group (see **Appendix F2**) contains 5 fields, organised in the following way:
 - a) Receiving stakeholder;
 - b) Message sender;
 - c) Communication objective (message);
 - d) Channels used; and

2.8 The Secretariat was appointed to follow up the application of the Communication Plan, and to keep it updated, as well as measure the efficiency of the Plan, twice in the year. (Action 01-03)

- 2.9 The Meeting noted the report from IATA which proposes the creation of a South Atlantic (SAT) Oceanic Error and Safety Bulletin (OESB) that will complement the existing North Atlantic (NAT) OESB. The SAT OESB will distribute information on best practices and ways to avoid errors when operating in the SAT Region and will align States and regulatory authorities' safety activities as it relates to regional safety management. The report proposes that the NAT OESB topics be reviewed by the SAT SOG for applicability in the SAT, by a project team to be created to facilitate the creation of a SAT OESB, and the SAT SOG consider and decide whether a current member from SAT States could support ongoing maintenance and revision of the regional document.
- 2.10 IATA requests that the SAT SOG agrees to develop and implement a SAT OESB document and invite SAT States to nominate a representative that would provide SAT OESB maintenance and revision on a continual basis. The Group was invited to review the NAT OESB document and decide on its applicability to the SAT region, create a project team, support nomination of a State representative, and endorse the draft SAT SOG Decision in as stated on paragraph 2.16.
- 2.11 The meeting remarks that the flight safety program's main objective is to reduce risk by identifying and analyzing errors and promoting safety awareness. The OESB plays a crucial role in promoting continuous education and awareness to improve safety. Foundational work needs to be done before adding a scrutiny group.
- 2.12 Delegates emphasizes the need of establishing a SAT safety policy, report, and safety culture. Brazil offered to be the representative to manage the bulletin.
- 2.13 The Meeting decided that the proposal is feasible and should be conducted by a dedicated project team should be established for a thorough review the NAT OESB and determine which topics are relevant to the SAT region.

-6- SOD ver 0.0

Project Title:	SAT OCEANIC ERRORS SAFETY BULLETIN PROJECT TEAM (SAT OESB) PROJECT TEAM - SAT OESB PT					
Parent Group:	SAT SOG					
Project Supervisory body:	SAT SOG					
Project Period:	SAT SOG/02					
Project Objectives:	Establish a South Atlantic (SAT) Oceanic Errors Safety Bulletin (OESB) document based on the North Atlantic (NAT) OESB. The SAT OESB document aims to provide guidance and best practices to operators in the SAT region to avoid errors and promote regional safety management.					
Project High Level <mark>Tasks</mark> :	 Review the NAT OESB and determine what topics are applicable to the SAT. Compose a prototype of a SAT OESB with relevant topics of concern for the region. Present a recommendation to the SAT SOG/2. Details DOUBLE cross check with RASG PA and GTE 					
Membership:	Team: -Subject matter of each state member of SAT Region; -Brazil is the project manager/leader; -United States; -ASECNA -IATA; and -Other aviation industry groups. Observers: IFALPA, CANSO,Other Subject matter experts will be invited as appropriate					
Coordination Requirements:	NAT SOG					
Project Outcomes:	Report back to the SAT SOG with a summary of the project team's review and a draft of a prototype of SAT OESB.					
Project Lead:	Brazil					
Kick-off meeting	Proposed date 14, June 2023 – 12:00 UTC					
Project Artefacts folder:	Link to be created by ICAO (portal.icao)					
Communication channels/ frequency:	WhatsApp / permanent E-mail / permanent Videoconference / monthly or as needed Meeting Agenda / monthly or as needed Meeting minutes / monthly or as needed					

Project Secretariat Support:	Not applicable
------------------------------	----------------

<<<<

WHY	The project aims to improve safety in the South Atlantic (SAT) by developing an SAT OESB document based on the North Atlantic (NAT) OESB and SAT region needs.			
WHAT	Project team is tasked with reviewing the NAT OESB document and determining if it can be applied to the South Atlantic (SAT) region.			
WHO	Project Team headed by Brazil and composed by a subject members from SAT states, United States, IATA and other aviation industry groups.			
WHEN	Feasibility report to be presented in the SAT SOG 02			

<<<<

SAT SOG Decision 01/01 – SAT OCEANIC ERRORS SAFETY BULLETIN PROJECT TEAM (SAT OESB PT)

That, a Project Team be established in order to elaborate the SAT oceanic errors safety bulletin (SAT OESB) aimed to improve safety in the South Atlantic airspace. The project team will review the NAT OESB document and determine which topics are relevant to the SAT region, compose a SAT OESB with relevant topics specific to the region, and present a recommendation to the SAT SOG/2 regarding the implementation and publication of the SAT OESB document.

SAT Safety Policy

- 2.14 The Meeting analyzed that establishing and disseminating the Safety Policy is crucial to promote stakeholder commitment and awareness in our Region. Establishing guidelines, parameters, and indexes are tools for solid Operational Safety development.
- 2.15 The policy fostering in the Group aims to create and maintain a positive operational safety environment that is supportive towards meeting safety objectives of the National Aviation Safety Plans (NASP) of the Civil Aviation Authorities (CAA) and the ICAO Global Aviation Safety Plan (GASP).
- 2.16 The Meeting approved the Safety Policy (Appendix G) and agreed to submit the Policy to the SAT SG for validation, in order to be adopted by all members of the Group for the continued improvement of Air traffic services over the South Atlantic (SAT) (Action 01-04)

Deliverable guidelines to SAT Safety Report

- 2.17 The Meeting was informed on the importance of establishing deliverable guidelines for an SAT Annual Safety Report. The paper outlines the provisions for statistical data and monitoring advice related to safety assessment and occurrence reporting, along with the recommended structure and metrics for the SAT Annual Safety Report. The guidelines proposed will help establish an effective annual safety report for the SAT group, focusing on identifying and mitigating regional safety risks.
- 2.18 The feasibility study to establish deliverable guidelines and KPIs for the SAT's Annual Safety Report (ASR) is proposed, and the creation of a project team is recommended to carry out the study, involving subject matters from various aviation groups and associations. The meeting is invited to approve

-8- SOD ver 0.0

the feasibility study, the creation of a project team with subject matters from SAT States, United States, IATA and other aviation industry groups.

- During the meeting, it was suggested that the North Atlantic and South Atlantic work towards harmonization by starting with a few key items from the North Atlantic's list of safety key performance indicators (KPIs). As the South Atlantic's capabilities and competencies evolve, more items could be added from the list. The United States also declares its support and assistance in identifying updated safety KPIs for the SAT Annual Safety Report initiative through their subject matter experts. **Senegal** offered to be the state representative to SAT Annual Safety Report.
- 2.20 After the discussion, the Group decided that the proposal is feasible, and it should be conducted by a dedicated project team should be established for a thorough review and creation of the SAT ASR.

Project Title:	SAT ANNUAL SAFETY REPORT (SAT ASR) PROJECT TEAM – SAT ASR PT				
Parent Group:	SAT SOG				
Project Supervisory body:	SAT SOG				
Project Period:	SAT SOG/02				
Project Objectives:	Improve aviation safety in the South Atlantic region by developing an annual safety report that will analyze safety data, identify trends, propose enhancements, and mitigate risks. The project aims to enhance safety awareness and culture, improve data quality and analysis, and promote collaboration among stakeholders in the region.				
Project High Level <mark>Tasks</mark> :	Review the NAT ASR and determine which KPIs and topics are applicable to the SAT.				
	2. Develop a prototype of a SAT Annual Safety Report with relevant topics of concern for the region.				
	3. Present a recommendation to the SAT SOG/2.				
	4. Details				
Membership:	Team:				
	-Subject matter experts from State members;				
	-Senegal is the project manager/leader;				
	-United States;				
	-ASECNA				
	-IATA; and				
	-Other aviation industry groups.				
	Observers: CANSO, IFALPA,				
	-Other Subject matter experts will be invited as appropriate				
Coordination Requirements:	NAT SOG				

Project Outcomes:	Report back to the SAT SOG with a summary of the project team's review and a draft of a prototype of SAT ASR.
Project Lead:	Senegal
Kick-off meeting	To be defined by the project team leader – 12:00 UTC
Project Artefacts folder:	Link to be created by ICAO (portal.icao)
Communication channels/ frequency:	WhatsApp / permanent E-mail / permanent Videoconference / monthly or as needed Meeting Agenda / monthly or as needed Meeting minutes / monthly or as needed
Project Secretariat Support:	Not applicable

<<<

WHY	The SAT Annual Safety Report PT is required to develop the annual SAT regional safety report.
WHAT	Project team is tasked with reviewing the NAT ASR document and developing an SAT annual safety report.
WHO	Project Team headed by Senegal, composed by subject matter experts from SAT States and United States, IATA and other aviation industry groups.
WHEN	To be presented in the SAT SOG 02

<<<

SAT SOG Decision 01/02 – SAT ANNUAL SAFETY REPORT PROJECT TEAM (SAT ASR PT)

That, a Project Team be established in order to elaborate SAT annual safety report (SAT ASR) which aims to improve aviation safety in the South Atlantic region.

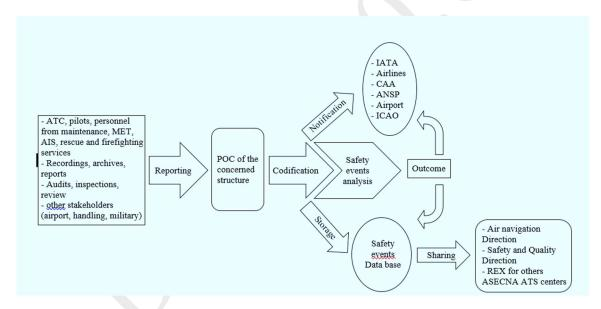
Delimitation of the SAT geographical area and assignments for reviewing SAT-SOG Terms of Reference (TOR)

- 2.21 WP/2.8....The meeting
- 2.22 The paper shall propose an amendment to the handbook of the SAT GROUP as necessary.
- 2.23 The Meeting agreed to submit, in coordination with SAT IMG, a paper to the SAT SG, presenting the interest to better define the Routes, FIR/UIRs, ACCs, ANSPs, States concerned in the SAT airspace. Also, the mentioned paper will urge the need for delineation of the airspace in the vertical plane. (Action 01-05)

-10- SOD ver 0.0

States/ANSP Safety Management Updates

- ASECNA provided an overview of current ATM operations in Dakar Oceanic FIR. The objective is to help the meeting identify the priority projects to be implemented and to provide inputs for the definition of the SAT Region CONOPS. As well, the meeting takes note on the implementation of Space Based Automatic Dependent Surveillance in Broadcast Mode (SBA) (ADS-B out 1090 MHz Extended Squitter (ES)) related to the continental survey carried out by ASECNA during the 3 years of use of this technology over oceanic and/or remote continental airspace; and also the future ConOps on the implementation of ASEPS (Advanced Surveillance-Enhanced Procedures Separation).
- 2.25 The ASECNA safety events collection and processing system was analyzed. It provides information regarding the safety events reporting and notification, the safety events analysis, the mitigation and correctives actions implementation and effectiveness, and the related documentation as well as the safety information sharing.
- 2.26 ASECNA safety events collection and processing system including reporting, notification, storage, and analysis is illustrated below: (APPENDIX...)



3. Database and common repository

Analysis on results of RMAs survey and sample data collection & Analysis of actions to harmonize/standardize RMAs procedures & Feasibility of a common repository of safety occurrences

- 3.1 An update on the analysis of the results of the RMAs survey and sample data collection performed by the South Atlantic Safety Oversight Group (SAT SOG) was presented. The SAT SOG aims to develop a plan to implement an SAT Region database and harmonize the procedures adopted by states for repository provision. The paper highlights the importance of establishing a safety database baseline and discusses the methodology and tools used to implement and maintain a database of safety-related occurrences reported by various stakeholders.
- 3.2 The SAT SOG conducted an online survey and a sample data collection from RMAs in the SAT Region to assess the feasibility of implementing a single database. All the actions mentioned in the

-11-

paper are included in the SAT-SOG annual working program for 2023. The meeting is invited to analyze the content of the paper and it triggered to other papers with actions related to the survey.

- 3.3 This Meeting took note of an analysis of actions aimed at harmonizing and standardizing the Regional Monitoring Agencies' (RMAs) procedures for a shared database between the three RMAs in their jurisdiction. The report resulted from the analysis of survey results, which identified common procedures among the RMAs and proposed creating a project team to analyze the feasibility of standardizing these procedures. The **United States** offered support on leading and coordinating the project team, which is formed by one subject matter expert from each RMA in the South Atlantic Region, as well as a representative from the United States.
- 3.4 The project team will conduct a detailed analysis of the current state of data collection, processing, and dissemination across the three RMAs and propose standardizing RVSM monitoring procedures, including standardizing forms, database management, and notification procedures, to ensure consistency and accuracy of data.
- 3.5 A proposal considering implementation a common repository of safety-occurrences for the SAT Region was exposed. The SAT SOG seeks to develop a plan to implement an SAT Region database and harmonize the procedures adopted by the States for repository provision. To achieve this, the SAT SOG conducted research with the RMAs to determine the best approach for data collection, processing, and dissemination. After standardizing the collected data, the note proposes conducting a feasibility study to determine whether centralizing the SAT SOG database within one RMA or partitioning the database across the three RMAs would be more viable.
- 3.6 The feasibility study will consider various factors such as data collection, processing, and dissemination efficiency, resource availability, and training requirements. The proposed feasibility study will provide valuable insights and inform the decision-making process for the SAT SOG and its stakeholders in the South Atlantic Region.
- 3.7 The meeting agreed that the proposal related to harmonizing and standardizing the Regional Monitoring Agencies' (RMAs) and feasibility analysis to implement an SAT Region database is feasible, and it should be conducted by a dedicated project team should be established to establish actions to harmonize and standardize RMAs procedures and analyze the feasibility of a database implementation.

Project Title:	SAT RMAs' HARMONIZATION AND STANDARDIZING RMAS PROCEDURES AND METHODOLOGIES PROJECT TEAM			
Parent Group:	SAT SOG			
Project Supervisory body:	SAT SOG			
Project Period:	SAT SOG/02			
Project Objectives:	The objective of the project is to identify differences in the processes of the RMAs (Regional Monitoring Agencies) in the SAT, specifically related to the assessment of collision risks.			
	The project will consist of two tasks: harmonizing and standardizing the common procedures of the RMAs, conducting a feasibility study and implementing a database (e.g. SERA)			
	Regular updates on the progress of these tasks will be presented at SAT			

-12- SOD ver 0.0

	SOG meetings.
Project High Level Tasks:	1. Task 1: harmonizing/ standardizing RMAs common procedures
	2. Task 2: feasibility study and database implementation progress
	3. Present tasks updates to the SAT SOG meetings
	4. Details
Membership:	Team:
	-Subject matter experts of each SAT RMAs;
	-United States is the project manager/leader/coordinator;
	-Observers
	-Subject matter experts will be invited as appropriate
Coordination Requirements:	NAT SOG
Project Outcomes:	Report back to the SAT SOG meetings with outcomes of the established tasks
Project <mark>Lead/Coordinator:</mark>	United States
Kick-off meeting	To be defined by the project team leader – 12:00 UTC
Project Artefacts folder:	Link to be created by ICAO (portal.icao)
Communication channels/	WhatsApp / permanent
frequency:	E-mail / permanent Videoconference / monthly or as needed
	Meeting Agenda / monthly or as needed
	Meeting minutes / monthly or as needed
Project Secretariat Support:	Not applicable

<<<

WHY	These actions aim to harmonize and standardize RMAs' procedures and methodologies to improve aviation safety in the South Atlantic region.		
WHAT	The establishment of a project team would provide a focus on identifying the gaps in the current processes of the RMAs and propose solutions to harmonize and standardize the procedures used. The team would also conduct a feasibility study and implement a database to track progress. The project's progress should be presented on SAT SOG meetings, ensuring transparency and accountability.		
WHO	Project Team will be led by United States, composed by a subject matter experts from each SAT RMA		
WHEN	To be presented in the SAT SOG meetings		

SAT SOG Decision 01/03 – SAT RMAS' HARMONIZATION AND STANDARDIZING RMAS PROCEDURES AND METHODOLOGIES PROJECT TEAM

That, a Project Team be established in order to fulfill the following tasks, harmonizing/standardizing RMAs common procedures, developing a feasibility study and database implementation progress. All these actions aim to harmonize and standardize RMAs' procedures and methodologies to improve aviation safety in the South Atlantic region.

NAT SOG and NAT CMA Fast Track Procedures

- 3.8 The Meeting was informed that NAT Region applies a fast-track methodology to advance safety occurrences between formal meetings: a decision-making procedure that does not require a meeting of all participants. This methodology's application to SAT SOG is of great value. Given that the Region has 3 RMAs from 2 different PIRGs, we might expect some challenges. As a result of these particularities, it would be helpful to analyse the fast-track methodology and determine its requirements, needs and risks to assess the feasibility of applying this procedure in the SAT SOG Region.
- 3.9 IATA and United States clarified that the fast track procedure applied to a safety event that requires a very quick response from the NAT bodies..... In fact the NAT has applied the procedure just once in the past years.
- 3.10 The Meeting decided to prepare a draft fast track procedure for the SAT GROUP taken into account the best practices of the document NAT SPG HANDBOOK DOC 001. The study must identify the differences between NAT and SAT in terms of structures and resources. The draft will be presented in the SAT SOG /02. (Action 01-06)

4. SAT Air Traffic statistics

Status of Conclusion 24/06: Traffic Statistics & Sources of statistical forecast. Traffic forecasting and statistical analysis.

- 4.1 The Conclusion 24/06 (See Appendix c)
- 4.2 The meeting analyzed that the NAT EFFG is responsible to the NAT SPG for providing economic, financial and traffic forecasting advice to the NAT SPG in order to ensure the cost-effective management of the aviation system within the ICAO NAT Region. Such supporting group has not been defined in the SAT structure.
- 4.3 The importance of statistics to elaborate traffic forecast for all bodies of the SAT GROUP was remarked, however, it was observed that the Conclusion 24/06 was approved in the past context of the group, before the current composition that includes the SAT SOG. Indeed, according the ToRs, the elaboration of traffic forecasts are not part of the SAT SOG duties.
- As well, the meeting take note that SATMA is already receiving data, related to the EUR SAM corridor, from the Demand Data Repository (DDR) provided by EUROCONTROL. See paragraph 4.13.

-14- SOD ver 0.0

4.5 The Meeting decided to prepare a paper to be submitted to the SAT SG, pointing out the importance of traffic forecasts in the general framework of the SAT, and recommending the coordination between the Steering Group and the concerned PIRGs, in order to identify options to receive adequate traffic forecast for the AORRA airspace and other sectors of SAT.(Action 01-07)

Traffic Picture in the EUR SAM corridor - 2022

- 4.6 SATMA has, among other duties, the compilation of statistical data regarding movements of all the ACCs in the EUR/SAM corridor (ACCs in the Canary Islands, Recife, Sal and Dakar) as well as the coordination in the drafting of the "Safety Assessment" document and further studies related with the Risk Analysis (RVSM and RNP10).
- 4.7 The importance of SATMA collection and treatment of statistical data of air traffic movements along the EUR-SAM Corridor during last years, has been strongly highlighted in earlier SAT meetings as a relevant data to take preventive actions, in line with the past evolution of these figures. Nevertheless, several issues were detected during last SATs meetings related to the statistical data presented:
 - Provided figures do not represent whole EUR/SAM Corridor since data is based exclusively on traffic that fly over Canarias FIR;
 - Regarding EUR/SAM Corridor Traffic Statistics Program, one of five programmes established by SAT 22 ATM WG, it was required to include information about Flight Level occupancy. This issue was needed also in the last AMC-S;
 - There are inconsistent and lack of operational data among ANSP to perform studies like safety analysis or traffic statistics.
- 4.8 The aim of this working paper is to cover the mentioned detected issues, SATMA monitoring performed in the EUR-SAM Corridor as well as the SAT CONCLUSION 24/06.
- 4.9 On the other hand, considering the needed to identify required traffic statistics and analysis to enable the SAT SG to make more accurate and predictable planning decisions, ENAIRE/SPAIN in collaboration with SATMA suggested establishing a new and unique air traffic data source to conduct this kind of reports: statistics analysis and Safety Assessments. This new data source was agreed in SAT-IMG01 where decision 01/01 and 01/02 provided also new recommendations:
 - There is a lack of foreseen traffic. Next report must include an expansion of time horizon for traffic figure monitoring (Task under revision).
 - That, Spain amends the aircraft equipment monitoring tables for the EUR/SAM corridor so that they include the values for PBCS requirements: mainly RCP240 and RSP180.
- 4.10 Even though global figures and conclusions could be obtained directly from the data provided by each ANSP with an easy and uncomplicated process, the data provided were not coherent among them. For instance, there were flight plans that are not registered by all involved ANSP, the operational information showed differences in terms of time, flight levels or coordination points, and even flight plans of the same day reported by the same ANSP with the same times but different trajectories.
- 4.11 Therefore, to increase the consistency of this operational data, hypothesis and assumptions were considered:

- The information supplied should be treated globally, so that lacking or mistaken information provided by an ANSP were corrected according with the rest of existing information for that flight. Therefore, time, flight level and coordination points were revised. For example: a total of 130.000 position reports was provided to SATMA. More information was extrapolated from this original data. Likewise, coordinates reports were associated with the closer waypoint possible.
- Whereas flight plan information had only a first and last point, the flight plan was extrapolated to the closer route. For instance, if the first flight plan was TENPA SAMAR, the final flight plan would be TENPA USOTI APASO VIDRI GDV SAMAR.
- Although the provided data of traffic outside of the EUR-SAM corridor were not relevant for the safety and statistical assessments, all data was processed similarly.
- 4.12 To sum up the information presented above, SATMA, to conduct the traffic and safety monitoring of the EUR/SAM corridor, every year has faced to main recurrent issues:
 - Elaboration of statistical data based on do not represent whole EUR/SAM Corridor since data is based exclusively on traffic that fly over Canarias FIR.
 - The data provided by each ANSP, to perform the "Safety Assessment, to increase the
 consistency of this operational data, several hypothesis and assumptions were
 considered.
- 4.13 ENAIRE/Spain in collaboration with SATMA suggested to the SAT IMG 01 establishing of new data source to cover the following area of interest identified for the SAT IMG: "Identify required traffic statistics and analysis to enable the SAT SG to make more accurate and predictable planning decisions".
- 4.14 The new one is the **Demand Data Repository (DDR)** provided by EUROCONTROL, as the Network Manager (NM). The DDR provides Past traffic data. These focus on traffic demand, and most recently filed flight plan traffic trajectories and actual trajectories from which can be used for any past analysis.
- 4.15 Regarding forecast, NM provides the following: Short-term forecasts are published four times a year. Medium-term forecasts look seven years ahead and build on the short-term forecasts.
- 4.16 The medium-term forecasts combine flight statistics with economic growth and with models of other important drivers in the industry such as costs, airport capacity, passengers, load factors, aircraft size, etc. The medium-term forecast is published in February and refreshed in September. This task will be carried out for next IMG meeting.
- 4.17 The Analysis performed by SATMA for 2022 in the EUR SAM corridor is shown in **Appendix H**

RCP/RSP TRIALS IN EUR/SAM CORRIDOR

4.18 In the scope of RMACG (Regional Monitoring Agencies Coordination Group), the Regional PBCS Monitoring Program has been assigned to existing RMAs. To determine compliance in the

-16 — SOD ver 0.0

applicable airspace, the State should obtain a sufficient sample from the applicable airspace of the Actual communication performance (ACP) of relevant communication transactions and Actual surveillance performance (ASP) of surveillance data delivery measured against RCP/RSP time values.

- 4.19 EUR/SAM Corridor States, via ESCIT group (contributory to SAT IMG), are studying the best approach to achieve a reduction of the longitudinal separation minima. One of the proposed options is to follow a PBCS implementation, ensuring RSP180 and RCP240 requisites in the area.
- 4.20 In that line, it has been concluded (in RMACG group) that already nominated RMAs are to be responsible of the monitoring of PBCS (RCP240 and RSP180) once PBCS is implemented. That will require an RMA monitoring plan for RSP180 and RCP240, and the first step is validate ATC Systems (PBCS local programs) to ensure they may measure properly CPDLC and ADS-C message delays.
- 4.21 To determine ground systems capabilities, and amendments to be incorporated in case, a trial was agreed between EUR/SAM states. Both CPDLC (RCP240) and ADS-C (RSP180) messages delays would be measured in a time window, comparing results with required time.
- 4.22 Although formal results have not been put in together for a global conclusion, it was concluded that all ground systems in EUR/SAM Corridor comply with TSP/RCP requisites.
- 4.23 Consequently, EUR/SAM Corridor States has stablished a procedure to send PBCS monitoring data to SATMA periodically, once PBCS is implemented, as part of the Regional Monitoring PBCS program for the Corridor.

5. Collision risk assessment and LHD

Status of Conclusion 24/07: Reduction in Collision Risk Assessment and large Height Deviation LHD & Mitigation of LHD: ATS incidents analysis, Human factors and AIDC. Related states /ANSPs programs

- 5.1 The Conclusion 24/07 is presented in Appendix I.....
- 5.2 The Meeting decided to foster joint activities with the Scrutiny Groups, in order to strengthen the mitigation actions for LHD events generated by ATS coordination errors. The Secretariat was appointed to coordinate the discussion of the SAT SOG needs in the next GREPECAS GTE meeting (CAR SAM regions), also push the participation of Scrutiny Groups' focal points in the incoming SAT SOG meetings. (Action 01-08)
- 5.3 Trinidad and Tobago exposed that Data Visualizations should be an integral element in the mitigation efforts and risk management of LHDs and Loop Errors. Using organized data from 2019 for the ANSP, the ATS and ANS Safety Department deployed an interactive Dashboard to drive the mitigation process in assessing the trends, ranking the deficiencies, improving collaboration between ATC interfaces and raising Safety Awareness among all stakeholders.

https://prezi.com/i/c2jipwjluw6f/ https://prezi.com/i/8-t8s0nctx7h/ SOD -17-

- The Meeting commended the progress made by Trinidad and Tobago, and recognized the value of the proposed tool to present in a simple manner the information on LHD, in benefit of understand the safety context of such events, however the Meeting consider that, as a first priority, the SAT SOG must focus in implement the provision of data by states and improve the processes for LHD analysis. CARSAMMA also is working in a dashboard to improve data visualization to be presented in the next Scrutiny Group (GTE) meeting.
- 5.5 The Meeting recommended the use and deployment of visualization data tools in all the scrutiny groups, looking forward the opportunity to use that tools in the future, in support of the SAT SOG activities.
- 5.6 SATMA presented a list of mitigation actions recommended on the scope of SAT meetings since RVSM was implemented....IP 5.1

Collision risk assessment: CARSAMMA, ARMA; SATMA

- 5.7 SATMA WP5.4 presented EUR/SAM Corridor CRM (2021).....discussion
- 5.8 The meeting.. discussion
- 5.9 In the SATMA study the most optimistic scenario was chosen (High Scenario), in which the 2019 level is recovered in mid-2023. The next four years was calculated, assuming a traffic growth rate of 57%, 19%, 10% and 3% in 2022, 2023, 2024 and 2025 respectively.
- 5.10 The Meeting remarked the increased traffic flow in the SAT area that is tending to a continuous growth in the next 3 years. In that sense, SAT members were urged to reinforce safety measures (procedures, ATM/CNS) and boost their participation in the activities carried on by the SAT GROUP in benefit of safety and flights efficiency. The Meeting decided to follow up this matter, and request a feedback from SAT states/regulators and ANSPs, to be received before the SAT SOG/02 (Action 01-09)
- 5.11 in order tending of traffic WP/5.3 recommending SAT SOG implementation of processes and procedures in the SAT to

5.5	5 e	Data for Collision Risk Model in EUR /SAM	SATMA
5.2	5	ARMA report on SAT States from the AFI region	ARMA
5.8	5	2021 Vertical Collision Risk (CRM) in the SBAO	CARSAMMA

- 5.12 IATA presented WP/5.3 recommending SAT SOG implementation of processes and procedures in the SAT to analyze, monitor, disseminate the Strategic Lateral Offset Procedure (SLOP) uptake in the region to create positive safety impact in the SAT region.
- 5.13 Discussion...data sources, ...processing

-18- SOD ver 0.0

- 5.14 <u>Consequently, the Meeting urge SAT states/Regulators and ANSPs to disseminate and oversight the application of SLOP procedure in their FIR/UIRs, aimed to reinforce safety and adequate TLS in SAT. (Action 01-10)</u>
- 5.15 As well, agreed to request the support of SATMA in order to carry on studies on the feasibility of integrating data of SLOP procedures in the methodology applied to Collision Risk Assessment, recognizing the complexity of such matter.(Action 01-11)
- 5.16 <u>In addition, the SAT SOG appointed Brazil and ASECNA, working in close coordination, and SATMA (coordinating with Spain) to initiate feasibility studies on acquisition of SLOP data taken from ATS automation systems, and prepare a preliminary report no later than six months. (Action 01-12)</u>

Actions to harmonize/standardize RMAs procedures related to LHD, LLD and LLE calculation

- 5.17 By the survey submitted to the RMAs analysis, it was identified that the collision risk assessment methodologies used by the Regional Monitoring Agencies (RMAs) in the EUR/SAM Corridor. The analysis found that only one RMA calculates lateral and longitudinal deviations, while all RMAs calculate vertical deviation. To address this discrepancy, SAT SOG proposes the establishment of a project team to evaluate the feasibility of disseminating knowledge on the collision risk assessment methodology used by SATMA and to consider the feasibility of a workshop to promote the implementation of this calculation in other RMAs.
- By adopting a standardized methodology, consistent and accurate assessment of collision risks in the region can be ensured. The meeting proposal was endorsed, and the meeting decided that this task should be added to SAT RMAs' Harmonization and Standardizing RMAs Procedures and Methodologies Project Team. See Decision 01-03.

PBCS implementation

- 5.19 Following the discussion at APIRG/25 (November 2022) and the presentation by the AFI Regional Monitoring Agency (ARMA) on the implementation of procedures supporting Performance Based Communications and Surveillance (PBCS) and non-compliance reporting in the AFI Region, the SAT IMG decided that all South Atlantic States would be invited to complete a survey (based on the ARMA questionnaire) on the status of planned PBCS implementation in their respective Radar Information Service (RISs).
- 5.20 CARSAMMA sent the questionnaire to the CAR SAM Contact Points in their respective languages, English and Spanish. Only five (05) states responded to the invitation and completed the requested questionnaire. The others did not respond or stated that they did not know about the theme and asked for clarification.
- 5.21 CARSAMMA believes that in the near future the PBCS concept should be familiarized with the Civil Aviation Authorities through a symposium.
- 5.22 It is also worth noting that CARSAMMA makes available on its portal the F2 RVSM Airworthiness Approval form with PBCS related fields. However, most states use an older version of the

SOD -19-

form. A new call is urgently needed to Civil Aviation Authorities to update and fill out the most recent form, so that CARSAMMA can start developing a PBCS database.

- 5.23 The Meeting agreed the need of a PBCS Symposium that brings together the South Atlantic States. The Secretariat was appointed to coordinate the support on training activities from some Agency / Organization in EUR/NAT or APAC Regions. (Action 01-13)
- 5.24 CARSAMMA informed that, aiming at maximum efficiency in its database maintenance work this March 2023, has made a new survey of aircraft with RVSM approvals. A ten-year sample from the oldest records, from 2000 to 2010, was used. The survey conclusions were exposed, as follows;
 - a) Point out that despite our efforts, the Agency faces certain difficulties concerning processes that depend on the contact of the Civil Aviation Authorities of the States in the Caribbean and South American region.
 - b) There are records, whose RVSM approvals should have already been renewed or cancelled; there are records that have changed operators, the RMA has not been notified, or an operator that no longer exists. However, these aircraft remain in the database as the communication to the RMA has not been made. This is the kind of issue that a **PBCS** database, when implemented, will face.
 - c) To demonstrate that, in the same way, CARSAMMA maintains an RVSM database, currently with about 8,000 files of F2/F3 forms and a list of approved RVSM aircraft, which, as of the date of this document, has 2,715 aircraft certified, it is perfectly possible to efficiently manage a PBCS database in the South Atlantic region, as long as the Civil Aviation Authorities collaborate to maintain direct and efficient communication.
 - d) Emphasize the importance of meeting the deadlines set by the relevant authorities, the need for transparent communication between the States and the RMA's, and completing the tasks necessary for the smooth progress of the work for the safety of the airspace.
- 6. Safety Training and Workshops
- 6.1 WP/6.1....
- 6.2 IATA will keep the SAT SOG informed on training options....
- 6.3 The meeting recognized the importance of identify the training gaps in the SAT members states in order to define a programme that fulfil the members necessities. Trinidad and Tobago was appointed to draft a survey on oceanic operation training needs, and will coordinate with Secretariat to be submitted to States. The results will be reported ASAP. (Action 01-14)

-20 — SOD ver 0.0

7. **Any other business**

Next meetings

- 7.1 SAT SOG /02 Virtual, **tentative** 6-7-8 November 2023 1200 1500 UTC. Verify vs. ACM and NAT meetings
- 7.2 SAT SOG/03 Sao Paulo, tentative 15-19 April 2024.

Report to the next SAT SG/01 meeting

7.3 TABLE TO BE PREPARED



SOD -21-

APPENDIX A

COTE D'IVOIRE

ARMA

Nonjabulo Gumede (VIA TEAMS) Henri Jacques Assi Ayebi

Air Navigation Services and

BRAZIL Aerodromes Safety Director

assiayebi@anac.ci

Luiz Antonio dos Santos

Divisão de Planejamento Ariel Yao Traore Kpangban Seção de Gerenciamento de ANS ATM/SAR Inspector and

Tráfego Aéreo - DECEA ATM Senior Expert luizantoniolas@decea.gov.br atraore@anac.ci

GHANA

Virginia ThaísGuedes Mignoni Evaristo

Departamento de Controle do Daniel Larbi Ansah

Espaço Aéreo – DECEA Regional Chief of Facility ATS mignonivtgme@decea.mil.br Ghana Civil Aviation Authority

dlarbi@caa.com.gh / danlarbi001@gmail.com

CARSAMMA (VIA TEAMS)

Charlene Roberta da Silva Moreira Aieta

charlenecrsma@cgna.decea.mil.br

Luiz Henrique Barreto de Moura Costa Freitas

barretolhbmc@cgna.decea.mil.br

Hévelin Aparecida Borges

hevelinhab@cgna.decea.mil.br

Renata Aguiar de Souza Gonçalves

renatarasg@cgna.decea.mil.br

Clarice Sotero

claricesoterocs@cgna.decea.mil.br

Ricardo Dantas Rocha

ricardordr@cgna.decea.mil.br

Reinaldo Brandão Taveira

taveirarbt@cgna.decea.mil.br

SENEGAL

Sidy Gueye (SAT SG Chairperson)

Director General ANACIM Sidy.gueye@anacim.sn

Papa Dibocor Sene

Director of Air Navigation and Airdromes

ANACIM

dibocor.sene@anacim.sn

Abibou Mbaye

ATM and SAR Manager

ANACIM

abibou.mbaye@anacim.sn

-22 — SOD ver 0.0

ASECNA (Senegal) Alexis Braithwaite

Awissoba Kpatcha Essozimna Manager ATS and ANS Safety

ATS Procedures Senior Officer abraithwaite@caa.gov.tt

ASECNA

wissobakpa@asecna.org Paul Rachel Mark

AISO assigned to ANS Safety

Charles Kanga Unit as Data Analysis

KANGACha@asecna.org pmark@caa.gov.tt
UNITED STATES

Mamour DIOUF Travis Fiebelkorn

DIOUFMam1@asecna.org Senior International Representative

FAA

Aïssatou Sy

ASECNA Representative in Senegal

syais@asecna.org

Jacob Auguste Edward Leye (VIA TEAMS)

ASECNA Representative in Senegal

leyejac@asecna.org

SPAIN - SATMA

Antonio Arias

SATMA Coordinator

ENAIRE

aariasf@enaire.es

Alexander Dorta Fumero

ATM Expert

ENAIRE / SATMA

Alexander.dorta@ineco.com

TRINIDAD & TOBAGO

Air Traffic Organization, Mission Support

Europe, Africa, Middle East

travis.fiebelkorn@faa.gov

Jennifer Kileo (VIA TEAMS)

Manager International Integration Staff

FAA Air Traffic Safety Oversight Service

jennifer.kileo@faa.gov

Danielle Crudden

Foreign Affairs Specialist

FAA Air Traffic Safety Oversight Service

danielle.f.crudden@faa.gov

25. Christine Falk

Operations Research Analyst

FAA Separations Standards Analysis

christine.falk@faa.gov

Jose Perez

Computer Specialist

FAA

jose.perez@faa.gov

SOD -23-

MILLERJ@iata.org

Virtual TEAMS

Chris Michalakis

Moebius, Leah (FAA) Technical Advisor

Zabriskie, Laura (FAA) Chris.Michalakis@dps.delta.com

jennifer.kileo@faa.gov

Rich Stark

URUGUAY Technical Advisors

Pablo Etchandy

Director de Seguridad Operacional ICAO

DINACIA

petchandy@dinacia.gub.uy Keziah Ogutu (TEAMS)

ATM/SAR Officer ESAF

CANSO kogutu@icao.int

Javier Venegas

Regional Director Eddian Mendez

Javier.venegas@canso.org ATM/SAR Officer NACC

emendez@icao.int

IATA

Mr. Jeffrey Miller Fernando Hermoza

Assistant Director, Americas Regional Office ATM/SAR Officer SAM

Operations, Safety and Security (OSS) fhermoza@icao.int

-24 — SOD ver 0.0

APPENDIX B LIST OF MEETING DOCUMENTS

WORKING PAPERS	AGENDA ITEM	TITLE	PRESENTED BY
1.1	1 a	Draft Agenda	Secretariat
1.2	1 b	ACM-S meeting SOD	Secretariat
1.3	1 d	SAT IMG/01 meeting SOD	Secretariat
2.1	2 b, d	IATA Proposal to Establish a South Atlantic Oceanic Errors Safety Bulletin	IATA
2.2	2 c	Proposal for the SAT Safety policy	SAT SOG
2.3	2 b	Proposal for an SAT SOG Communication Plan	SAT SOG
2.4	2 d	Proposal for deliverable guidelines for a SAT annual safety report	SAT SOG
2.5	2 a	SAT SOG working Plan	SAT SOG
2.6	2 f	Status of ATM operations in Dakar oceanic FIR	ASECNA
2.7	2 f	Increase ASECNA Airspace Capacity: Implementation of ASEPS (Advanced Surveillance-enhanced procedural separations) in Dakar oceanic airspace	ASECNA
2.8	2 e	Delimitation of the SAT geographical area and assignments for reviewing SAT-SOG Terms of Reference (TOR)	SAT SOG
2.9	2 f	ASECNA safety events collection and processing system	ASECNA
3.1	3	Operational safety occurrence reports (Air Safety Report) effective management	IATA
3.2	3 d	Benchmarking with NAT SOG and NAT CMA. Fast Track Procedures	SAT SOG
3.3	3 a	Analysis on results of RMAs survey and sample data collection	SAT SOG
3.4	3 b	Analysis of actions to harmonize/standardize RMAs procedures	SAT SOG
3.5	3 c	Feasibility of a common repository of safety occurrences	SAT SOG
4.1	4 a	Status of Conclusion 24/06: Traffic Statistics	SAT SOG
4.2	4 b	Traffic Picture in the EUR/SAM Corridor 2022	SATMA
4.3	4	RCP/RSP trials in EUR/SAM Corridor	SATMA
5.1	5 b	PBCS Preparation Questionnaire for SAT States	CARSAMMA
5.2	5	ARMA report on SAT States from the AFI region	ARMA

SOD -25-

WORKING PAPERS	AGENDA ITEM	TITLE	PRESENTED BY
5.3	5	Creating positive safety impact through capture and analysis of Strategic Lateral Offset Procedure (SLOP)	IATA
5.4	5 d	EUR/SAM Corridor CRM (2021)	SATMA
5.5	5 e	Data for Collision Risk Model in EUR /SAM	SATMA
5.6	5 c	Data Visualization in Air Traffic Management: Mitigation of LHDs, Risk Management and Monitoring	Trinidad and Tobago
5.7	5 g	Analysis of collision risk assessment methodologies in the EUR/SAM corridor	SAT SOG
5.8	5	2021 Vertical Collision Risk (CRM) in the SBAO	CARSAMMA
6.1	6	Creating an effective SAT SOG training framework	Trinidad and Tobago
INFORMATION PAPERS	AGENDA ITEM	TITLE	PRESENTED BY
1.1	1	Meeting schedule	Secretariat
1.2	1	List of meeting documents	Secretariat
1.3	1 c	Review of the ICAO 41 Assembly	Secretariat
5.1	5 c	List of Mitigation actions	SATMA
5.2	5 b	Prospects for a PBCS database	CARSAMMA

APPENDIX C — LIST OF APPENDICES

,	APPENDIX D — ACTION ITEM LIST	Т
APP	ENDIX E — SAT SOG/01 DECISI	ONS
	Y	
	Deposit CAT C	C
A	APPENDIX XX —REPORT TO SAT S	Մ
	(paragraph xx refers)	
	,	
I .	į	

SOD -27-

APPENDIX nn
FOLLOW UP - ACM-S (MADRID, JUNE 2022) MEETING ACTIONS

ID#	ACTION	REMARKS	WHO	WHEN	COMMENTS
ACM-S-01	States in the SAT area to submit their occurrence reports, including Large Height Deviation (LHD) reports, as well as the monthly data returns to the respective regional monitoring agencies	SoD, Para. 2.1.	All	With immediate effect	WHO : ALL TO BE REVIEWED AT SAT SOG /01
ACM-S-02	Develop and present a detailed AIDC implementation activity plan and associated implementation status/updates to the SAT IMG/1 meeting	SoD, Para. 2.3.	All	SAT IMG/1	ON GOING SEE SAT IMG/01 SoD Action Item R- 02
ACM-S-03	Review the coordinated PBCS monitoring process for all FIRs in the SAT Region and discuss this with the RMAs and RMACG	SoD, Para.	All	SAT IMG/1	ON GOING SEE SAT IMG/01 SoD Decision SAT IMG/01-3
ACM-S-04	Prepare an action item table from the S-SAT SoD Appendix D, with updated information on implementation status		Secretariat SAT IMG chair SAT SOG chair	IMG/1 SAT	NOT APPLICABLE TO SAT SOG ***
ACM-S-05		ACM-S SoD, Para. 7.7.	SAT SOG	SAT SOG/1	ITEM 2
ACM-S-06	Submit the survey on data collection to the three RMAs, analyze the results obtained, and define the feasibility to implement a common repository of safety occurrences	SoD, Para. 7.7.	SAT SOG	SAT SOG/1	ITEM 3

-28 – SOD ver 0.0

ID#	ACTION	REMARKS	WHO	WHEN	COMMENTS
ACM-S-07	Address the pending items of Conclusions SAT 24/06 and SAT 24/07, regarding traffic statistics and reduction in collision risk assessment and LHD, respectively	SoD, Para. 7.7.	SAT SOG	SAT SOG/1	ITEM 4 Conc SAT 24/06** ITEM 5 Conc SAT 24/07**
ACM-S-08	Submit a progress report to the SAT SG meeting	ACM-S SoD, Para. 7.7.	SAT SOG	SAT SOG/1	On going
ACM-S-09	State Letter for the nomination of SAT-IMG members	ACM-S SoD, Para. 8.1.	Secretariat SAT IMG chair		COMPLETED
ACM-S-10	Collect data/information from the SAT ANSPs and airspace users in preparation of SAT IMG/1		Secretariat All SAT IMG members	SAT IMG/1	COMPLETED

^{**} Note: See the following references from SAT/24:

CONCLUSION 24/06: TRAFFIC STATISTICS

That,

- a) ASECNA and SATMA are requested to conduct and provide statistic on navigation specifications of aircraft which operate in the EUR/SAM corridor and report to SAT 25;
- b) FAA is requested to share global traffic forecast to assist SAT Group with forward planning, and the SAT Group to obtain from the NAT its existing programmes in traffic forecasting and statistical analysis tools;
- c) ARMA and CARSAMMA to explore the possibility of providing the SAT with additional traffic statistics and analysis to enable the SAT Group to make more accurate and predictable planning decisions;
- d) All SAT States/FIRs in the AFI Region which have not done so, are requested to provide traffic data from January 2017 to March 2019 to ARMA, not later than 30 June 2019, to be included in the Collision Risk Assessment 13 which commences on 1 July 2019; and
- e) SAT Regional Monitoring Agencies are urged to consider as far as practicable, harmonization of reporting subjects and/or format for traffic statistics, taking

SOD -29-

into consideration the feedback provided by the mathematicians computing the TLs, and in collaboration with the NAT where feasible.

Note: It is recommended to use ICAO sources of statistical forecast as bases for Regional planning decisions.

CONCLUSION 24/07: REDUCTION IN COLLISION RISK ASSESSMENT AND LARGE HEIGHT DEVIATION LHD

That,

- a) Civil Aviation Authorities of SAT member States/FIRs are requested to ensure that height monitoring is conducted regularly for all aircraft on their registry.
- b) SAT States/FIRs that have not done so are requested to implement AIDC and to address the Human Factors in Coordination Failures which are factors impacting negatively on the Target Levels of Safety and report to SAT 25.
- c) SAT States/FIRs are urged to give priority attention to addressing Coordination Failures between ACCs in order to enhance RVSM safety, including the implementation of awareness programmes to mitigate human error induced Coordination Failures, and conduct remedial actions to mitigate the risks.

***Note: Reference from S-SAT Appendix D

APPENDIX - D

LIST OF SAT PRIORITY PROJECTS FROM ACM/1

First priority

- 1. Contingency plans harmonization;
- 2. Performance based (PBCS/PBN) separation minima implementation;
- 3. Space based ADS-B implementation and operation.

Second priority

- 4. AIDC/AMHS implementation;
- 5. Harmonization of NAT and SAT CONOPS elements to the extent possible;
- 6. Assignment of flight levels;
- 7. HF communication issues (urgent safety issue);

APPENDIX nn

SAT IMG/01 DECISIONS

SAT IMG/01 -Summary of Discussions

E-1

E-1

APPENDIX E — SAT IMG/01 DECISIONS

Reference/Title	Description	Comments	Status
SAT IMG/01-1 Inclusion of RCP240 and RSP 180 values into the aircraft equipment monitoring tables	That, Spain amends the aircraft equipment monitoring tables for the EUR/SAM corridor so that they include the values for RCP240 and RSP 180.	To be included into the next report for the SAT IMG/02 meeting	On-going
SAT IMG/01-2 Expand the time horizon for traffic number monitoring in the EUR/SAM corridor	That, Spain expands the time horizon for traffic figures within the EUR/SAM corridor so that the range includes traffic figure from the past year (Y-1), the actual/current year (Y) and the next year (Y+1)	To be included into the next report for the SAT IMG/02 meeting	On-going
SAT IMG/01-3 Submit survey on PBCS implementation, analyze the results obtained, and present them to the next meeting	That: a) the SAT IMG members are invited to complete a survey (similar to the one from ARMA) in order to determine the readiness for PBCS Implementation; b) the ICAO Secretariat analyse the results of the survey; and report the results to the next SAT IMG/02 meeting.	Survey launch before end 2022 3 months comments period Share the results with the 3 SAT RMAs Preparation of WP for SAT IMG/02	On-going
SAT IMG/01-4 Implement solutions for the improvement of flight efficiency and flight level occupancy in the EUR-SAM corridor	That, SAT ANSPs are invited to provide the solutions to mitigate flight level limitations and improve flight level occupancy for existing and future flights within the EUR/SAM corridor	State Letter to be sent Follow up at SAT IMG/02	On-going
SAT IMG/01-5 Organisation of ESCIT/03 meeting in Q1/2023	That, in accordance with the SAT IMG ToRs, the ESCIT/03 meeting will be organized as early as possible in 2023 with the main priority to assess and improve the air navigation system capacity and efficiency within the EUR/SAM corridor.	State Letter invitation to be sent ESCIT report to be presented at SAT IMG/02	On-going
SAT IMG/01-6 Establishment of a SAT Contingency Plan Review Project Team	That, a Project Team be established in order to review and propose amendments to the ATM Operational Contingency Plan for the South Atlantic, to verify the accuracy of the information particular to each SAT FIR, and to publish the SAT Contingency Plan as a new SAT DOC 002.	State Letter for nominations to be sent Series of virtual meetings Participation in the AFI workshop PT report to be presented at SAT IMG/02	On-going

APPENDIX E SAT SOG's Bi-annual Working Programme Version 1.

*Note.- V= Virtual meeting

Activity	Participants	Frequency	March 2023	April 2023	May 2023	June 2023	July 2023	August 2023	September 2023	October 2023	November 2023	December 2023	January 2024	February 2024	March 2024	April 2024	May 2024	June 2024	July 2024	August 2024	September 2024	October 2024	November 2024
Bi-Annual SAT-SOG meeting (alternating in person/virtual)	SAT-SOG members	Bi - Annually	X				X				V*				X								V*
Video conference for coordination of planning and action monitoring	SAT-SOG Chairteam and ICAO	Bimonthly	Х		х		х		х		х		х		Х		х		х		х		х
Coordination of activities - RMA	SAT-SOG and RMA representatives	Bimonthly or as needed	1	Х		Х		Х		Х		Х		Х		Х		Х		Х		Х	
Coordination of implementation actions - SAT IMG	SAT-SOG and IMG representatives	Quarterly				х				х				Х				х				х	
Project team meetings: SAT Oceanic Errors Safety Bulletin Project Team (SAT OESB PT)	Project team	Frequency will be established by the project Team		Th	e proj	ect To	eam, v	which	was a	pprov	red at	SAT S	SOG/0	1 med	eting,	will e	stabli	sh its	comm	unica	tion p	lan	
Project team meetings: SAT Annual Safety Report (SAT ASR PT)	Project team	Frequency will be established by the project Team		Th	e proj	ect Te	eam, v	which	was a	pprov	ed at	SAT S	SOG/0	01 med	eting,	will e	stabli	sh its	comm	unica	tion p	lan	
Project team meetings: Task 1: harmonizing/ standardizing RMAs common procedures Task 2: feasibility study and database implementation progress) Task 3: Analysis of Collision Risk Assessment Methodologies in the EUR/SAM Corridor	Project team	Frequency will be established by the project Team		Th	e proj	ect Te	eam, v	which	was a	pprov	ved at	SAT S	SOG/0	01 med	eting,	will e	stabli	sh its	comm	unica	tion p	lan	

APPENDIX F1

SAT SOG'S STAKEHOLDERS REGISTER

ID	Stakeholder	Point of Contact (POC) full name	Country/ Organisation	Telephone	E- mail
ALFA	Chairteam SAT SOG	Luiz Antônio dos Santos (Chairman) Alexis Brathwaite (Vice Chairman) Virginia Mignoni (Assistant)	DECEA/Brazil DECEA/Brazil		
BRAVO	South American (SAM) Office - ICAO		<i>></i> 7		
CHARLIE	SAT Regional Monitoring Agencies				
DELTA	States and Organisations in the SAT Region				
ЕСНО	IATA Regional Offices				
FOX	Other ICAO Regional Offices	X			
GOLF	SAT IMG				
HOTEL	SAT SG	,			
INDIA	NAT SOG				
JULIET	NAT CMA				
KILO	Other NAT groups				

LIMA	SAT observers				
------	---------------	--	--	--	--



APPENDIX F2

SAT SOG'S COMMUNICATION PLAN

Receiving Stakeholder	Message Sender	Communication objective (message)	Channels used	Frequency of communication
Vice Chair and ICAO	SAT SOG Chairman /Assistant	Coordination of action planning and monitoring	E-mail and/or WhatsApp	Permanent
LIMA RO			Videoconference	Bimonthly
RMAs	SAT SOG Chairman		Meetings/meeting date	Bimonthly
and stakeholders	/Assistant	Coordination of activities	WhatsApp	
			E-mail	Permanent
~ . =			E-mail	Permanent
SAT	SAT SOG Chairteam	Coordination of actions	Videoconference	Annual
		Coordination of implementation actions	E-mail	Permanent
SAT IMG	SAT SOG Chairteam		Videoconference	Annual
SAT SG	SAT SOG	Sending actions for approval	Study notes at meetings	Semiannual
3.7.1 To G		Coordination of Harmonisation actions	E-mail	Permanent
NAT Groups	SAT SOG Chairteam		Videoconference	On-demand
	SAT SOG Chairteam and	Disseminate meeting minutes and SAT group initiative	Newsletter sent by e-mail	Bimonthly
All stakeholders	ICAO Lima Regional Office	Disseminate documents and actions of the group	Group page on ICAO Portal	Permanent
	Office	Presenting initiatives of the SAT Region	Face-to-Face Meeting	Semiannual
International Civil Aviation Organization	ICAO LIMA Regional	Coordinate actions of interest to the SAT SOG	Video conference	Annual
(ICAO)	Office	Submit dissemination material.	E-mail	Annual
SAT Member States	SAT SOG	Surveys to map needs and expectations	SurveyMonkey	On-demand
and observers	SAT SOG	Presentation and dissemination of the group's actions	Meeting	Semiannual
	RMAs	Point of Contact (POC) training and reporting updates.	Training	Annual

APPENDIX G

SAT Safety Policy

Safety is the SAT SOG core function. The Group is committed to developing an organisational culture that provides the conditions for executing safe practices and encourages effective operational safety reporting (voluntary and mandatory). SAT-SOG aims to foster effective communication between its *stakeholders* (ANSPs, airspace users, CSPs, States and relevant stakeholders) to promote the safety of operations. Further seeking to develop, implement, maintain, and constantly improve strategies and processes to ensure that all our aviation activities receive balanced organisational resources. SAT SOG will aim to achieve the highest level of safety performance and meet regional safety objectives under national and international standards, the Global Aviation Safety Plan (GASP), and the Global Air Navigation Plan (GANP).

Objective

The objective of the SAT Member States is to maintain and, where possible, improve the agreed safety standards in all activities supporting the provision of Air Navigation Services in the SAT Region:

- All states involved are responsible for delivering the agreed level of safety performance in providing Air Navigation Services in the South Atlantic Region.
- All involved states are accountable for delivering the agreed safety performance in aircraft operations in the South Atlantic Region.
- All states involved must raise awareness of the importance of the good reporting culture with internal and external users and follow the processes established in processing messages for the monitoring bodies.
- Safety in the SAT Region is managed through the organisation and activities of the relevant implementation and oversight groups established by the SAT SG, in coordination with nonmember States and observers, to achieve its Safety Objective.

Guiding principles

The SAT SOG will act to:

Clearly define all accountabilities and responsibilities for the delivery of safety performance
concerning the provision of air navigation services and participation in SAT SOG and its
contributory bodies;

- Maintain continuous processes that monitor safety performance and establish and measure objectives, targets and performance indicators for operational safety to follow up the level of safety achieved;
- Encourage operational safety assurance activities as a way to continuously improve the services
 provided concerning safety performance, as well as to monitor the implementation processes for
 maintaining operational safety;
- **Support** safety management activities that will result in a Just Culture, foster safety best practices, encourage effective reporting and communication;
- **Distribute** safety information and SAT operating requirements to stakeholders;
- Establish and implement hazard identification and risk management processes in order to
 eliminate or mitigate safety risks associated with air navigation services supporting aircraft
 operations in the South Atlantic Region; and
- Incentivize all SAT member states to contribute experts to the SAT SOG or one or more of its various subgroups and support the overall safety management in the Region.

Conclusion

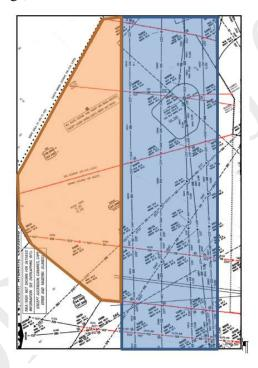
The achievement of an effective safety culture is recognised as a vital element in establishing, achieving and maintaining satisfactory levels of safety performance. To accomplish it, a just culture is crucial to promote best management practices to improve safety awareness. The SAT Safety Policy was created to harmonise with ICAO objectives and civil aviation safety-related activities within its jurisdiction. Promoting the SAT Safety Policy also enables a system where all airspace users are invited to collaborate on understanding the safety concept in the SAT Region and how we, as members of its airspace, can improve it.

APPENDIX H

SATMA ANALYSIS PERFORMED IN 2022

It is needed to clarify the scope of the figures in the EUR/SAM corridor:

- The traffic that has overflown any part of UN741, UN866, UN873 and UN857 ATS ROUTE is considered Traffic in the EUR/SAM corridor (blue area).
- The traffic that has overflown any part of the ACCs in the EUR/SAM corridor (ACCs in the Canary Islands, Recife, Sal and Dakar) represented like blue and orange areas, see next image, is considered Traffic in the EUR/SAM Area.



Picture 1. Global flights— EUR/SAM Corridor (2022)

Considering the mentioned new source data, a dept analysis has been conducted in the EUR/SAM corridor/area. An extract of this study, focused on the global figures, are broken down as follows:

	EUR/	SAM Corrido	(2022)		
MONTH		2022		2021	% VAR
MONTH	Random	Corridor	Area	TOTAL	∕₀ van
JANUARY	467	3141	3608	1728	109%
FEBRUARY	481	2613	3094	1339	131%
MARCH	494	3022	3516	1536	129%
APRIL	537	3170	3707	1456	155%
MAY	541	3160	3701	1856	99%
JUNE	520	3424	3944	1898	108%
JULY	540	3704	4244	2274	87%
AUGUST	589	3659	4248	2450	73%
SEPTEMBER	525	3543	4068	2345	73%
OCTOBER	459	3415	3874	2707	43%
NOVEMBER	484	3592	4076	2876	42%
DECEMBER	625	3814	4439	3397	31%
AVERAGE	522	3355	3877	2155	90%
TOTAL	6262	40257	46519	25862	80%

Table 4. Traffic picture in the EUR/SAM Corridor (2022)

			GCCC EDUMO GOBEG	GVSC AMDOL BAMUX	GVSC OBOMO ONOBI	GOOO ARAGO DEKON	SBAO JOBER MAGNO
FUR/SAM	Corridor (2022)	1	GUNET	BIKOM	POMAT	GANAK	MOVGA
YEAR	COP	%	IPERA IXIKU	BOTNO	RUKAV	GOGSO	VUNOK
2022 (Area)	69177	53.5%	KUXOV	GARPO	TARIM	NANIK	
2022 (Corridor)	53155	54.0%	PIXED	KENOX	ULTEM	POKSI	
			XIGLU	MOGSA	XIBOT	TASIL	
				NATAS	XIGLU		

Table 5. Global figures NOT Planned RFL – EUR/SAM Corridor (2022)

EUR/SAM Area (2022)								
AIRLINE	FLIGHTS	% TOTAL	% AC.					
TAP	9400	20.2%	20.2%					
IBE	3556	7.6%	27.9%					
TAM	3153	6.8%	34.6%					
AFR	2927	6.3%	40.9%					
AEA	2524	5.4%	46.3%					
DAL	1908	4.1%	50.4%					
KLM	1883	4.0%	54.5%					
том	1801	3.9%	58.4%					
UAL	1524	3.3%	61.6%					
AZU	1387	3.0%	64.6%					
BAW	1342	2.9%	67.5%					
LAN	1303	2.8%	70.3%					
DLH	1256	2.7%	73.0%					
TUI	754	1.6%	74.6%					
ETH	727	1.6%	76.2%					
ARG	591	1.3%	77.5%					

EUR/SAM Corridor (2022)								
	<u> </u>							
AIRLINE	FLIGHTS	% TOTAL	% AC.					
TAP	8586	21.3%	21.3%					
TAM	2945	7.3%	28.6%					
IBE	2826	7.0%	35.7%					
AEA	2011	5.0%	40.7%					
AFR	1926	4.8%	45.4%					
DAL	1908	4.7%	50.2%					
том	1708	4.2%	54.4%					
UAL	1524	3.8%	58.2%					
AZU	1381	3.4%	61.6%					
KLM	1099	2.7%	64.4%					
DLH	985	2.4%	66.8%					
BAW	827	2.1%	68.9%					
TUI	754	1.9%	70.7%					
LAN	745	1.9%	72.6%					
ETH	718	1.8%	74.4%					
TFL	512	1.3%	75.7%					

Table 6. Global figures per airline – EUR/SAM Corridor (2022)

EUR/SAM Area (2022)

EUR/SAM Corridor (2022)

% A.

15.4%

26.6% 35.7%

43.7%

51.5%

58.6%

65.4%

69.9%

73.6%

76.7%

TYPE	CANT	%	% A.	
A339	6916	14.9%	14.9%	
B789	6081	13.1%	27.9%	
A332	4198	9.0%	37.0%	
377W	4003	8.6%	45.6%	
788	3558	7.6%	53.2%	
38M	3046	6.5%	59.8%	
763	2749	5.9%	65.7%	
359	2282	4.9%	70.6%	
21N	1875	4.0%	74.6%	
20N	1250	2.7%	77.3%	

Table 7. Global figures per aircraft type – EUR/SAM Corridor (2022)

EUR/SAM Area (2022)							
TRAFFIC FLOWS	FLIGHTS	%	% A.				
LIMAL IPERA POMAT TASIL VUNOK	5888	13.6%	13.6%				
VUNOK TASIL POMAT IPERA LIMAL	4745	11.0%	24.6%				
MAGNO DEKON AM DOL TENPA ORVEK	3483	8.1%	32.7%				
CVS IPERA LIMAL	2393	5.5%	38.3%				
LIMAL IPERA CVS	2071	4.8%	43.1%				
BIPET GUNET BOTNO ERETU UTRAM	1697	3.9%	47.0%				
ROSTA EDUMO KENOX NANIK JOBER	1396	3.2%	50.2%				
LIMAL IPERA BVT	1190	2.8%	53.0%				
MOVGA BIKOM ULTEM	981	2.3%	55.3%				
MAGNO DEKON AM DOL TENPA PUCLO	899	2.1%	57.4%				
ULTEM XUVIT NANIK JOBER	834	1.9%	59.3%				
LIMAL IPERA SNT	785	1.8%	61.1%				
ULTEM BIKOM MOVGA	758	1.8%	62.9%				
SNT IPERA LIMAL	723	1.7%	64.5%				
ULTEM LUMPO	689	1.6%	66.1%				

Table 8. Global figures per trajectory/Route – EUR/SAM Corridor (2022)

EUR/SAM Area (2022)

LONG SAIN AICA (2022)							
2022	%						
46288	99.5%						
34639	74.5%						
39900	85.8%						
22698	48.8%						
29813	64.1%						
22320	48.0%						
22347	62.0%						
38867	83.6%						
45808	98.5%						
	2022 46288 34639 39900 22698 29813 22320 22347 38867						

(*) RSP information is obtained from flight plan (B2B services from NM)

(**) Hypothesis based on: Traffic crossing LPPO FIR has RSP180/RCP240.

Table 9. Global figures equipment and capabilities – EUR/SAM Corridor (2022)

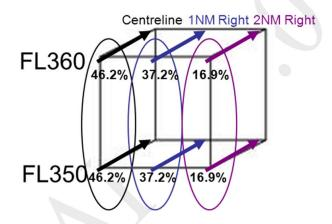
APPENDIX I

Method for incorporating SLOP estimates into the vertical collision risk estimate.

The effect of SLOP on $P_y(0)$ is different for same and opposite direction traffic depending on the usages of the offsets (i.e. 1NM Right or 2NM Right of track centreline).

Figure 1 shows the pairwise vertical interaction for same direction traffic, using illustrative flight levels and the SLOP proportions.

Figure 1: SLOP for same direction pairwise vertical interaction for same direction case

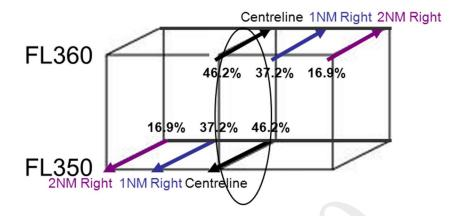


The total probability of pairwise vertical interaction for the same direction case is calculated by combining the proportions of traffic at each of the three options.

$$P_{V interaction}(same) = 0.462^2 + 0.372^2 + 0.169^2$$

Figure 2 shows the pairwise vertical interaction for opposite direction traffic, using illustrative flight levels and the SLOP proportions.

Figure 2: SLOP for same direction pairwise vertical interaction for opposite direction case



This results in the following estimated probability of pairwise vertical interaction for opposite direction aircraft:

$$P_{Vinteraction}(opp) = 0.462^2$$

It can be seen that each of equations 1.3 to 1.5 follow a similar format shown in equation 4.

$$N_{az} = \{\cdots\} P_y(0) \frac{\lambda_x}{S_x} \begin{cases} E_z(same)[same \ direction \ crossing \ speeds] \\ + E_z(opp)[opposite \ direction \ crossing \ speeds] \end{cases}$$

Eqn 1

Since the vertical interactions between aircraft pairs are different for same and opposite direction traffic, the resulting benefit that this has on $P_y(0)$ is also different for same and opposite direction cases. The kinematic factors for same and opposite direction traffic are also different and as a result of this the benefit of SLOP on $P_y(0)$ must be considered separately for same and opposite direction traffic. This creates equation 5, which sets out how the benefits of SLOP on the operational vertical risk are calculated.

$$N_{az} = \{\cdots\} \frac{\lambda_x}{S_x} \begin{cases} P_{V \text{ interaction}}(same) P_y(0) E_z(same) [same \text{ direction crossing speeds}] \\ + P_{V \text{ interaction}}(opp) P_y(0) E_z(opp) [opposite \text{ direction crossing speeds}] \end{cases}$$

Eqn 5

The collision risk estimate (CRE) assumes a random distribution of SLOP based on the observed SLOP usage for the last quarter of the calendar year being assessed. The maximum contribution to the CRE would occur when there is an equal distribution of usage among the three options (0 nm, 1nm and 2nm).

APPENDIX XX

APPENDIX XX

APPENDIX XX

APPENDIX XX

APPENDIX XX

APPENDIX XX